Deleted: ¶



PRODUCTS 2

Immingham Green Energy Terminal

TR030008

Volume 8

8.7 Table of Errata

June 2024

Infrastructure Planning (Applications: Prescribed Forms and Procedure) Regulations 2009 (as amended)

Deleted: ¶



Since the submission of the application for development consent a limited number of errors or omissions in the application documentation have been identified.

For each erratum we have identified the document to which the error relates along with a statement about the nature of the amendment and the additional or corrected text shown in bold.

Errata listed in this document are errors which are minor in nature. Errata is not included in the list below for application documents which are going to be updated during the course of the DCO application. Instead in those cases the errors will be picked up when an updated version of the particular DCO application document is provided to the Examination.

Application Document Reference	TR030008/APP/8.7
Author	Air Products BR

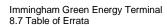
Version	Date	Status of Version
Version 1	06 February 2024	Procedural Deadline A
Version 2	13 March 2024	Deadline 1
Version 3	3 May 2024	Deadline 3
Version 4	4 June 2024	Deadline 4



Immingham Green Energy Terminal DCO Application Table of Errata

Errata List No.	Document Title and Reference Number	Paragraph Number	Page Number	Nature of Amendment/ Reason for Change	Correction	Deadline	
1	Statutory and Non-statutory Nature Conservation Plans [APP-020]	Document properties title in PDF	N/A	The document properties title for the PDF states A428 Black Cat to Caxton Gibbet improvements. This is an administrative error	A428 Black Cat to Caxton Gibbet improvements TR030008_Immingham_Green_Energy_Terminal_4.10_Statutory and Non-statutory Nature Conservation Plans	A	Deleted: [APP-020]
2	ES Chapter 8: Nature Conservation (Terrestrial Ecology) [APP-050]	8.1.4	8-1	In Chapter 8: Nature Conservation (Terrestrial Ecology) it states that there was an Appendix 8F: Draft Protected Species Licences however this wasn't required and therefore wasn't included within the application. Reference to it should therefore be removed from Chapter 8.	Appendix 8.F: Draft Protected Species Licences Appendix 8.F: Arboricultural Impact Assessment	A	Deleted: [APP-050]
3	ES Chapter 8: Nature Conservation (Terrestrial Ecology) [APP-050]	Table 8-1	8-7	Text incorrectly refers to the Arboricultural Impact Assessment as Appendix 8.G instead of Appendix 8.F.	Arboricultural Impact Assessment, which covers the impacts of the Project on the TPO woodland is provided at Appendix 8.G Appendix 8.F [TR030008/APP/6.4].	A	Deleted: [APP-050] Deleted: [TR030008/APP/6.4].


Planning Inspectorate Scheme Ref: TR030008 Application Document Ref: TR030008/APP/8.7





Errata List No.	Document Title and Reference Number	Paragraph Number	Page Number	Nature of Amendment/ Reason for Change	Correction	Deadline	
4	ES Chapter 8: Nature Conservation (Terrestrial Ecology) [APP-050]	Table 8-1	8-7	Text incorrectly refers to the Arboricultural Impact Assessment as Appendix 8.G instead of Appendix 8.F.	The loss of part of the woodland from Long Strip is fully assessed in the Arboricultural Impact Assessment at Appendix 8.G Appendix 8.F [TR030008/APP/6.4] and in this chapter Environmental Statement ("ES") Chapter 8: Nature Conservation (Terrestrial Ecology) [TR030008/APP/6.2] in Section 8.8 as well as ES Chapter 13: Landscape and Visual Impact [TR030008/APP/6.2].	A	Deleted: [TR030008/APP/6.4] Deleted: [TR030008/APP/6.2] in Section 8.8 as well as ES Chapter 13: Landscape and Visual Impact [TR030008/APP/6.2]
5	ES Chapter 8: Nature Conservation (Terrestrial Ecology) [APP-050]	Table 8-1	8-9	Text incorrectly refers to the Arboricultural Impact Assessment as Appendix 8.G instead of Appendix 8.F.	A single veteran ash tree was located in the TPO woodland of the Long Strip during arboricultural surveys (see Arboricultural Impact Assessment at Appendix 8.GF Appendix 8.F ITR030008/APP/6.4] for full details).	A	Deleted: [APP-050] Deleted: [TR030008/APP/6.4] for full details).
6	ES Chapter 8: Nature Conservation (Terrestrial Ecology) [APP-050]	Table 8-1	8-12	Text incorrectly refers to the Arboricultural Impact Assessment as Appendix 8.G instead of Appendix 8.F.	The extent of tree removal is presented in the Arboricultural Impact Assessment at Appendix 8.G Appendix 8.F JTR030008/APP/6.4].	A	Deleted: [APP-050] Deleted: [TR030008/APP/6.4].

Planning Inspectorate Scheme Ref: TR030008 Application Document Ref: TR030008/APP/8.7



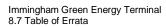


Document Title and Reference Number	Paragraph Number	Page Number	Nature of Amendment/ Reason for Change	Correction	Deadline	е	
ES Chapter 8: Nature Conservation (Terrestrial	Table 8-1	8-24	Text incorrectly refers to the Arboricultural Impact Assessment as Annendix 8 G instead of	A single veteran ash tree was located in the TPO woodland of the Long Strip during arboricultural	Α		Deleted: [APP-050]
20010957)			Appendix 8.F.	surveys (see Arboricultural Impact Assessment at Appendix 8.G			(
				TR030008/APP/6.4] for full details).			Deleted: [TR030008/APP/6.4] f
ES Figure 22.1: Major Accidents and Disasters Study Area, Key Receptors and Locations	N/A	N/A	ES Figure 22.1 was mistakenly not submitted with the application and needs to be added into the application.	N/A	A		Deleted: ES Figure 22.1:
ES Chapter 21: Ground Conditions and Land Quality	Table 21-12	21-42	The text relating to the depth encountered column for Granular Glacier Till Deposits reads	Between 16.76.4m bgl and 22.5m bgl Between 16.76m bgl and 22.5m	А		Deleted: [APP-063]
<u>v</u>			"Between 16.76.4m bgl and 22.5m bgl" in error. The .4m should be deleted.	-9			(2000)
ES Appendix 8.B: Preliminary Ecological	Paragraph 2.3.14	13	Paragraph 2.3.14. states that a narrow band of woodland	Paragraph 2.3.14 A narrow band of woodland approximately 40m in	А		
Appraisal Report <u>IAPP-181</u>			located on the north side of Laporte Road and that the same woodland band also continues south from Laporte Road and is essentially spli into two halves by the road. The paragraph then states that only the	Laporte Road; the same woodland band also continues south from Laporte Road and is essentially t split into two halves by the road, although only the northern section is within the Site			Deleted: [APP-181]
	ES Chapter 8: Nature Conservation (Terrestrial Ecology) [APP-050] ES Figure 22.1: Major Accidents and Disasters Study Area, Key Receptors and Locations ES Chapter 21: Ground Conditions and Land Quality [APP-063] ES Appendix 8.B:	Reference Number ES Chapter 8: Nature Conservation (Terrestrial Ecology) [APP-050] ES Figure 22.1: Major Accidents and Disasters Study Area, Key Receptors and Locations ES Chapter 21: Ground Conditions and Land Quality [APP-063] ES Appendix 8.B: Preliminary Ecological Paragraph 2.3.14	Reference Number ES Chapter 8: Nature Conservation (Terrestrial Ecology) [APP-050] ES Figure 22.1: Major Accidents and Disasters Study Area, Key Receptors and Locations ES Chapter 21: Ground Conditions and Land Quality [APP-063] ES Appendix 8.B: Preliminary Ecological N/A N/A N/A N/A 21-42	ES Chapter 8: Nature Conservation (Terrestrial Ecology) [APP-050] Table 8-1 Table 8-1 Table 8-1 Table 8-24 Text incorrectly refers to the Arboricultural Impact Assessment as Appendix 8.G instead of Appendix 8.F. ES Figure 22.1: Major Accidents and Disasters Study Area, Key Receptors and Locations ES Chapter 21: Ground Conditions and Land Quality [APP-063] Table 21-12 Table 21-12 The text relating to the depth encountered column for Granular Glacier Till Deposits reads "Between 16.76.4m bgl and 22.5m bgl" in error. The .4m should be deleted. ES Appendix 8.B: Preliminary Ecological Appraisal Report [APP-181] Paragraph 2.3.14 Appraisal Report [APP-181] Paragraph 13 Paragraph 2.3.14. states that a narrow band of woodland approximately 40m in width is located on the north side of Laporte Road and that the same woodland band also continues south from Laporte Road and is essentially spli into two halves by the road. The paragraph then states that only the northern section of the woodland is	Reference Number Number Number Number Number Table 8-1 Table 8-1 Rescription (Terrestrial Ecology) [APP-050] Number Table 8-1 Table 8-1 Rescription (Terrestrial Ecology) [APP-050] Rescripti	ES Chapter 8: Nature Conservation (Terrestrial Ecology) [APP-050] Table 8-1 8-24 Text incorrectly refers to the Arboricultural Impact Assessment as Appendix 8.G instead of Appendix 8.F. Appendix 8.F. ES Figure 22.1: Major Accidents and Disasters Study Area, Key Receptors and Locations ES Chapter 21: Ground Conditions and Land Quality [APP-063] Table 21-12 The text relating to the depth encountered column for Granular Glacier Till Deposits reads "Between 16.76.4m bgl and 22.5m bgl" in error. The .4m should be deleted. Table 21-12 Table 21-13 Table 21-14 Table 21-15 Table 21-15 Table 21-15 Table 21-16 Table 21-17 Table 21-18 Table 21-19 Table 2	ES Chapter 8: Nature Conservation (Terrestrial Ecology) [APP-050] Appendix 8.F. ES Figure 22.1: Major Accidents and Disasters Study Area, Key Receptors and Locations and Land Quality [APP-063] ES Chapter 21: Ground Conditions and Land Quality [APP-063] Table 21-12 21-42 Text incorrectly refers to the Arboricultural Impact Assessment as Appendix 8.G instead of Appendix 8.F. ES Figure 22.1: Major Accidents and Disasters Study Area, Key Receptors and Locations ES Chapter 21: Ground Conditions and Land Quality [APP-063] Table 21-12 21-42 The text relating to the depth encountered column for Granular Glacier Till Deposits reads Between 16.76.4m bgl and 22.5m bgl in error. The .4m should be deleted. ES Appendix 8.B: Paragraph 2.3.14, states that a narrow band of woodland approximately 40m in width is located on the north side of Laporte Road and sis essentially split into two halves by the road, although only the northern section of the woodland is absortinity split in two halves by the road, although only the northern section of the woodland is Boundary Boundaries Boundary Both sections of Source and Source and Site Boundary Both sections of Source and Source and Source and Source and Site Boundary Both sections of Source and

Deleted: [TR030008/APP/6.4] for full details).

Deleted: ES Figure 22.1:


Deleted: [APP-063]





Errata List No.	Document Title and Reference Number	Paragraph Number	Page Number	Nature of Amendment/ Reason for Change	Correction	Deadline	
				incorrect. The section of woodland to the south of Laporte Road is included in the redline site boundary however this is solely to temporarily restrict access to this area while construction works in the vicinity are being constructed.	north of Laporte Road only.		
11	ES Chapter 9: Nature Conservation (Marine Ecology) [APP-051]	Paragraph 9.8.148	9-122	ES Chapter 9 [APP-051, Paragraph 9.8.148] refers to a distance of 1-2 m from the source of impact marine	TTS and Ref 9-107 quantitative	A	Deleted: [APP-051]
				piling 1.5m diameter piles. This should be 1-2km.	thresholds for percussive pile driving are reached indicates that there is a risk of a behavioural response in fish within around 2-3km from the source of impact marine piling for 2.3m diameter piles and 1-2 m 1-2km from the source of impact marine piling 1.5m diameter piles.		(Coccoon 1
12	ES Appendix 18.A: Flood Risk Assessment [APP-209]	Paragraph 3.2.27	23	The FRA [APP-209, Paragraph 3.2.27] states compliance with the Sequential Test is demonstrated in	Given the above, the Sequential Test to site selection is technically	A	Deleted: [APP-209]
				the Planning, Design and Access Statement. However, there is no such document title in the application and should refer instead to Planning Statement.	required to ensure compliance with the NPSfP, the NPPF and PPG. Compliance with the Sequential Test is demonstrated in the Planning, Design and Access Statement Planning Statement (TR030008/APP/7.1).		Deleted: (TR030008/APP

PP/7.1).

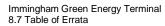




Link Nin	Document Title and Reference Number	Paragraph Number	Page Number	Nature of Amendment/ Reason for Change	Correction	Deadline	
13	ES Chapter 2: The Project [APP-044]	Paragraph 2.4.79	2-39	The ES [APP-044, Paragraph 2.4.79] refers to ES Table 2-9 in error and should refer to ES Table 2-10.	There would be six phases of development in total (see Table 2-9 Table 2-10).	A	
14	Non-technical summary [APP-042]	Paragraph 3.4.13	10	in the hydrogen production unit will be (harmlessly) emitted with the flue	harmlessly emitted with the	A	Deleted: Non-technical summary [APP-042] Deleted: [APP-042].
15	ES Chapter 18: Water Use, Water Quality, Coastal Protection, Flood Risk and Drainage [APP-060]	Table 18-1: Consultation summary table	18-31 and 18- 37	The responses to North East Lindsey Drainage Board and the Canal and River Trust consultation response incorrectly refers to correspondence from Anglian Water on 27 July 2023 confirming the offer for non-potable supply.		A	Deleted: [APP-060]
16	ES Chapter 18: Water Use, Water Quality, Coastal Protection, Flood Risk and Drainage [APP-060]	18.8.9	18-94	correspondence from Anglian Water	A response received by Air Products from Anglian Water in late July on 25 May 2023 indicates that a commercial offer has been made which would	A	Deleted: [APP-060]



Errata List No.	Document Title and Reference Number	Paragraph Number	Page Number	Nature of Amendment/ Reason for Change	Correction	Deadline	:	
					provide the water needs for the full Project (Phases 1 to 6).			
17	ES Chapter 18: Water Use, Water Quality, Coastal Protection, Flood Risk and Drainage [APP-060]	Table 18-1: Consultation Summary Table	18-35 and 18- 36	Table 18.1 incorrectly states that a 1m buffer for maintenance purposes is no longer required.	Correspondence from the Environment Agency has confirmed that the requirement of a 1 m buffer for maintenance purposes is no	1		Deleted: [APP-060]
					longer required is not required for the sea defence but is required for the fluvial defences at Stallingborough for the duration of the Bridleway diversions.			
18	ES Chapter 18: Water Use, Water Quality, Coastal Protection, Flood Risk and	18.6.1	18-62	Text incorrectly refers to Ref 18-35 instead of Ref 18-30	Humber Flood Risk Management Strategy (note that this strategy is currently being updated and will be	1		
	Drainage [APP-060]				incorporated into the assessment should the update be complete and made publicly available) (Ref 18-35) (Ref 18-30).			Deleted: [APP-060]
19	ES Chapter 18: Water Use, Water Quality, Coastal Protection, Flood Risk and	18.6.30	18-68	Text incorrectly refers to the initial draft Humber Flood Risk Management Strategy (2021 –	The initial draft Humber Flood Risk Management Strategy Humber River Basin District Flood Risk	1		
	Drainage [APP-060]			2027) instead of the Humber River Basin District Flood Risk Management Plan 2021-2027.	Management Plan 2021-2027 (2021-2027) (Ref 18-35) advises that improvements to Humber Estuary modelling are ongoing			Deleted: [APP-060]
				Text incorrectly states that the improvements to Humber Estuary modelling have been completed.	have been completed as part of the developing Humber 2100+ project, which is redefining the strategic			

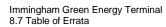




Errata List No.	Document Title and Reference Number	Paragraph Number	Page Number	Nature of Amendment/ Reason for Change	Correction	Deadline
					approach to managing tidal risk on the Humber.	
	ES Chapter 18: Water Use, Water Quality, Coastal Protection, Flood Risk and Drainage [APP-060]	Table 18-11: Importance of Receptors	18-80	Text incorrectly states that North Beck Drain is a non-WFD surface waterbody with limited aquatic fauna and biodiversity.	The importance of the North Beck Drain is considered to be Low, this is a non-WFD surface water body with limited aquatic fauna and biodiversity with no associated	1
					economic or social use. The North Beck Drain is a high certainty chalk river, part of CaBA catchment 40, Lincolnshire Chalk Streams. Chalk rivers are	
					listed as Priority Habitat under the UK Biodiversity Action Plan. The North Beck Drain (unique WFD waterbody identifier GB104029067575) is designated	
					as a Heavily Modified Water Body due to its uses for Flood Protection, Land Drainage and Urbanisation. It was classified as Moderate (2019). Although, the	
					North Beck Drain (in terms of Water Quality) is now considered as a High importance receptor, it is nonetheless the case that the	
					effects on this watercourse remain as per ES Chapter 18 [APP-060] and remain not significant.	

Deleted: [APP-060]

Deleted: [APP-060] and remain not significant.






Errata List No.	Document Title and Reference Number	Paragraph Number	Page Number	Nature of Amendment/ Reason for Change	Correction	Deadline
21	ES Chapter 18: Water Use, Water Quality, Coastal Protection, Flood Risk and Drainage [APP-060]	18.8.74	18-104	Text incorrectly references a "Hold the Line" management policy in the Humber Flood Risk Management Plan.	In line with Shoreline Management Plan ("SMP") (Ref 18-39) and the Humber Flood Risk Management Plan ("FRMP") (Ref 18-35) 'Hold the Line' management policy it is assumed that the crest height of the Environment Agency flood defences will be raised to maintain the 0.5% AEP standard of protection afforded by the flood defences over the operation of the development. the Environment Agency will progress the Halton Marshes Phase 2 flood alleviation scheme taking an adaptive approach in Immingham to provide appropriate flood resilience to existing port development in line with predicted sea level rise in the Immingham, Humber Flood Risk Area.	1
22	ES Appendix 18.A: Flood Risk Assessment [APP-209]	1.2.2	1	Text incorrectly states the Site's Flood Zone 3a designation as being due to the presence of flood defences along the Port of Immingham and estuary frontage.	The Environment Agency Flood Map for Planning ("FMfP") (Ref 1-1) identifies that the landside part of the Site is located entirely within Flood Zone 3a. For clarity, the Flood Zones do not take into account the presence of defences and represent the undefended scenario. (due to the	1

Deleted: [APP-060]

Deleted: [APP-209]





Errata List No.	Document Title and Reference Number	Paragraph Number	Page Number	Nature of Amendment/ Reason for Change	Correction	Deadline
					presence of flood defences along the Port of Immingham and estuary frontage).	
23	ES Appendix 18.A: Flood Risk Assessment [APP-209]	2.7.6	11	Text incorrectly refers to the initial draft Humber Flood Risk Management Strategy (2021 – 2027) instead of the Humber River Basin District Flood Risk Management Plan 2021-2027. Text incorrectly states that the improvements to Humber Estuary modelling have been completed.	The initial draft Humber River Basin District Flood Risk Management Plan 2021 to 2027 Humber Flood Risk Management Strategy (2021 – 2027) (Ref 1-18) (Ref 1-28) advises that improvements to Humber Estuary modelling are ongoing have been completed as part of the developing Humber 2100+ project, which is redefining the strategic approach to managing tidal risk on the Humber.	1
24	ES Appendix 18.A: Flood Risk Assessment [APP-209]	3.3.10	31	Text contained out of date information relating to the current position of the Humber 2100+ Partnership	In parallel with ongoing investment on the ground, the Humber 2100+ project (Ref 1-29) is redefining the strategic approach to managing tidal risk on the Humber. It will identify the most sustainable, credible and cost-effective approach to managing tidal flooding over the next 100 years, with a particular focus on the first 25 years, taking into account predicted sea level rise and climate change. The Humber 2100+ partnership is made up of 12 local	1

Deleted: [APP-209]

Deleted: [APP-209]





Errata List No.	Document Title and Reference Number	Paragraph Number	Page Number	Nature of Amendment/ Reason for Change	Correction	Deadline	
					authorities, the Humber Local Enterprise Partnership ("LEP") and the Environment Agency partnership (Ref 1-29), made up of 11 local authorities and the Environment Agency, is working together to safeguard the future of the Humber in the face of climate change, setting the direction for the next 100 years.		
25	ES Chapter 9: Nature Conservation (Marine Ecology) [APP-051]	9.8.222	9-150	Text incorrectly refers to Paragraph 9.8.106 instead of Paragraph 9.8.94		1	
26	ES Chapter 2: The Project [APP-044]	Table 2-1: Parameters for Work No. 1a	2-15	Text omits reference to Sheet 2 of the Works Plans	Approach jetty between point "B" on Sheets 2 & 3 of the Works Plans [TR030008/APP/4.2]	1	
27	ES Chapter 12: Marine Transport and Navigation [APP-054]	Table 12-1: Consultation Summary Table on Marine Transport and Navigation	12-5 and 12- 10	Text incorrectly refers to a draught of 14m instead of 12.8m.	The Terminal would be able to accommodate vessels of length up to 250m and draught up to 4412.8m.	1	
28	ES Appendix 12.A: Navigational Risk Assessment [APP-191]	2.3	8	Text incorrectly refers to a draught of 14m instead of 12.8m.	The Terminal would be able to accommodate vessels of length up to 250m and draught up to 4412.8m.	1	

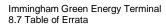
Deleted: [APP-051]

Deleted: ES Chapter 2: The Project [APP-044]

Deleted: [TR030008/APP/4.2]

Deleted: [APP-054]

Deleted: [APP-191]





Errata List No.	Document Title and Reference Number	Paragraph Number	Page Number	Nature of Amendment/ Reason for Change	Correction	Deadline	
29	Appendix 8.F: Arboricultural Impact Assessment [APP-185]	Annex B Tree Survey Schedule	72	Text under column 'Tree works to facilitate the Project' incorrectly states '-' instead of 'remove' for	Remove	1	Deleted: [APP-185]
30	Appendix 8.F: Arboricultural Impact Assessment [APP-185]	Annex B Tree Survey Schedule	75	Tree ID IT365. Text under column 'Tree works to facilitate the Project' incorrectly states '-' instead of 'remove' for Tree ID IT390.	Remove	1	Deleted: [APP-185]
31	Appendix 8.F: Arboricultural Impact Assessment [APP-185]	Annex B Tree Survey Schedule	27	Annex B Tree Survey Schedule has been duplicated and incorrectly inserted after Annex A: Tree Constraints	Delete Page 30 of 143 in the PDF	1	Deleted: [APP-185]
32	ES Chapter 21: Ground Conditions and Land Quality [APP-063]	21.8.10	21-74	("ACMs2) - Replacement of '2' with closing quotation mark Text states that both samples found to contain asbestos during the 2023 Ground Investigation were from the East Site – Hydrogen Production (Work No 5). This is incorrect and only one of the samples found to contain asbestos was located in Work No 5. The other was located within Work No 3.	During the 2023 Ground Investigation two samples out of thirty analysed noted to contain asbestos or asbestos containing materials ("ACMs"2). Both samples came from the East Site, Hydrogen Production (Works No 5). One sample came from the 'East Site - Hydrogen Production Facility' (Work No 5) and one from the 'East Site - Ammonia Storage' (Work No. 3).	1	Deleted: [APP-063]
33	ES Chapter 2: The Project [APP-044]	2.5.32	2-50	This paragraph incorrectly refers to "Paragraph 2.5.22", where this should read "Paragraph 2.5.24" and	Temporary closure will be required for the construction of all of the temporary and permanent	1	Deleted: ES Chapter 2: The Project [APP-044]

Deleted: [APP-185] Deleted: [APP-185]



Errata List No.	Document Title and Reference Number	Paragraph Number	Page Number	Nature of Amendment/ Reason for Change	Correction	Deadline
				similarly, where this paragraph refers to "Paragraph 2.5.39", it should read "Paragraph 2.5.41".	accesses required for the Project to construct the accesses, further details of the accesses are provided in Paragraph 2.5.22 Paragraph 2.5.24 of this ES Chapter. Temporary closure and diversion of Public Rights of Way ("PRoWs") as well as temporary and permanent removal of informal access is required to facilitate the Project, further details relating to PRoWs are provided in Paragraph 2.5.39 Paragraph 2.5.41 of this ES chapter.	
34	Outline Landscape and Ecology Management Plan [APP-225]	1.1.5	2	This paragraph incorrectly refers to a requirement "preventing commencement" where it should refer to preventing those works being brought into "operational use"	This Outline LEMP relates to those landside elements associated with the East Site and West Site within Work No. 3, Work No. 5, and Work No. 7. Schedule 2 of the draft DCO TR030008/APP/2.1] includes a requirement preventing commencement of any part of those works being brought into operational use until details of the associated landscape and ecology measures, the timing of their provision and a plan for their establishment and maintenance has been submitted and approved by North East Lincolnshire Council ("NELC").	

Deleted: [APP-225]

Deleted: [TR030008/APP/2.1]



Errata List No.	Document Title and Reference Number	Paragraph Number	Page Number	Nature of Amendment/ Reason for Change	Correction	Deadline
35	ES Chapter 9: Nature Conservation (Marine Ecology) [APP-051]	9.9.4 (a)	<u>9-155</u>	There are inconsistencies in the description of mitigation following amendments to the oCEMP which have been made in response to the ExQ2 (BIO2.2) [PD-014]. The reference to percussive marine piling in this paragraph should read marine piling. Also the reference to Table 9-16 in this paragraph is incorrect and should refer to Table 9-15.	No percussive marine piling is to take place within the waterbody between 1 April and 31 May inclusive in any calendar year. No percussive marine piling is to take place within the waterbody between 1 April and 31 May inclusive in any calendar year. This will minimise the potential impact on the greatest number of different migratory fish in the Humber Estuary, in accordance with the periods identified in Table 9-16 Table 9-15, and also the more vulnerable earlier life stages of a number of migratory fish species 19	4
<u>36</u>	ES Chapter 9: Nature Conservation (Marine Ecology) [APP-051]	9.9.5	9-155/9-156	There are inconsistencies in the description of mitigation following amendments to the oCEMP which have been made in response to the ExQ2 (BIO2.2) [PD-014]. The references to percussive marine piling in this paragraph are amended.	The upstream migration of river lamprey takes place almost exclusively at night (Ref 9-57). There is also an increase in glass eel migratory activity during the night time (Ref 9-127). During the periods 1 March to 31 March, 1 June to 30 June and 1 August to 31 October inclusive, piling will be restricted at night. Specifically, no percussive piling will be undertaken from 19:00 to 07:00 in March, September and October and between sunset and sunrise in June and August. Percussive	4



Immingham Green Energy Terminal 8.7 Table of Errata

Document Title and Reference Number	Paragraph Number	Page Number	Nature of Amendment/ Reason for Change	Correction	Deadline
				mMarine piling operations that have already been initiated will, however, be completed where an immediate cessation of the activity would form an unsafe working practice. This restriction does not apply to percussive marine piling that can be undertaken outside the waterbody at periods of low water which will limit the potential effects of underwater marine piling noise on the nocturnal movements of river lamprey and glass eels.	